KINGS CREEK

PARCEL 4 IM11-(8)D DB 523/400 AREA=167.51 Ac.+/--

S 25'48'25" W

25.00

PROPERTY LINE HEREBY VOIDED

PARCEL 8 TM11-(8)DI DB 523/406 AREA=99.68 Ac.+/-

VIRGINIA STATE GRID YORK COUNTY DATUM

PROPERTY LINE ALONG CREEK

RMA LINE

PROPERTY LINE HEREBY VOIDED

PARCEL 2

222 ACRES +/-

U.S. NAVAL MINE DEPOT

## PLAT SHOWING RESUBDIVISION OF WHITTAKERS MILL TRACT

BRUTON DISTRICT DATE: 05/28/98

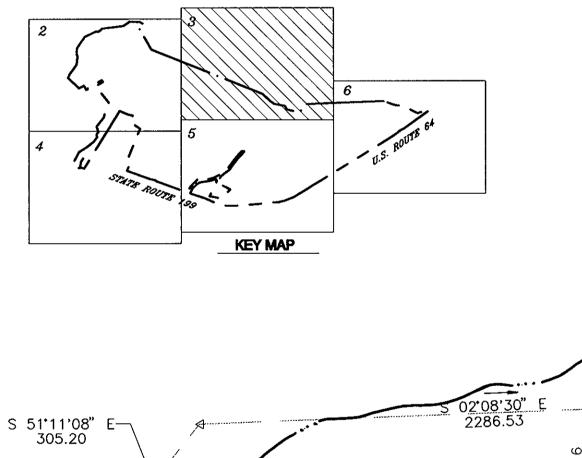
YORK COUNTY, VIRGINIA SCALE: 1"=200'

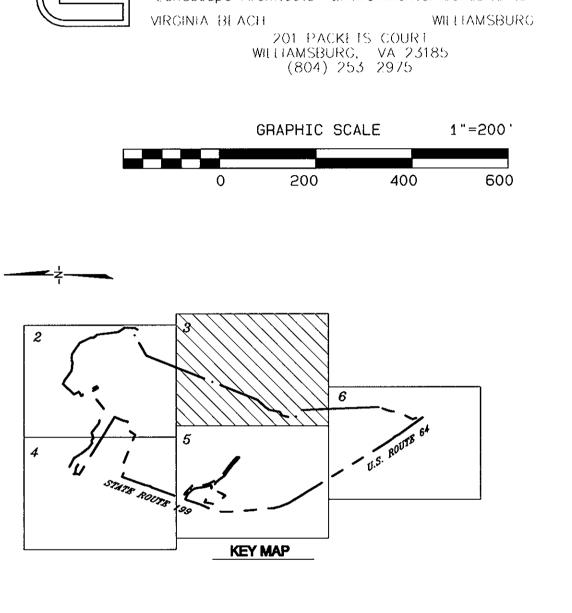
SHEET 3 OF 6




## Langley and McDonald, P.C.

Engineers · Surveyors · Planners Landscape Architects · Environmental Consultants







MATCH LINE SEE SHEET 5

569°56'02E 579.04

S60°38'32W \_\_\_181.61

S84\*42'36W<sup>-</sup> 271.15

N70'06'53W-249.90

N50°18'03W; 344.42

P/L IS C/L CREEK~

TIE LINE

PROPERTY LINE-HEREBY VOIDED

-S 43°44'00" W 290.87

\$ 60°39'47" W-123.56

<del>.</del> 584°12′18W 564.60

- \$88°05'59E 349.05

TM 11- (10)A P.B. 10 PG. 192

264.80

-S 35°38'58" W 164.49

PROPERTY LINE HEREBY VOIDED

-S 10°16'31" W 319.69

